Introduction to the U.S Public Land Survey System

- System Design
- History of Public Domain
- Local Original Surveys
- Retracement Survey

Boundary Description

The North 165.00 feet of the South 528.00 feet of Northeast quarter of the Northeast quarter of Section 16, Township 24 North, Range 5 East of the Willamette Meridian in King County Machington

EXHIBIT "B"

That portion of Northwest quarter of the Northeast quarter of Section 28, Township 25 North, Range 5 East of the Willamette Meridian, in King County, Washington, described as follows:

24th Street, dated July 2005, on the with the City of Bellevue Survey Section.

Thence along the west line thereof South 0°42°18° West 30.00 feet to the south right-of-way margin of M.E. 24th Street.

Thence along said south margin South 88°2°18° East 45.78 feet Englanding.

The Company of the Section 10° Company o


feet:
Thence parallel with the south margin of N.E. 24th Street North
88°24'18' West 30.45 feet
Thence North 33°12'34' West 50.00 feet to the Point of
Beginning, and there ending, all in King County, Washington.

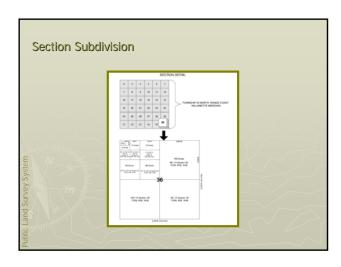
Containing 1,250 square feet.

That portion of Lot 20, Block 2 NORTHRUP HEIGHTS, according to the plat thereof recorded in Volume 55, pages 87, in King County, Washington, described as follows:

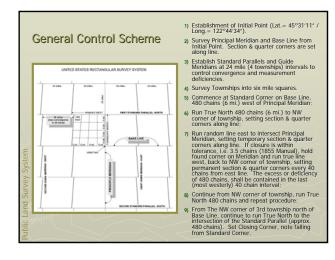
Thence concentric with said Construction Centerline and southeasterly through a central angle of 0°0-14 vs. subtended by an arc knight of 7.30 feet to the east line South 1°16-43. West 8.49 feet to the Southeast corner of Lot 20.

Thence along the south line thereof North 88°24'18' West 95.01 feet to the **Point of Beginning**, and there ending, all in King County, Washington.





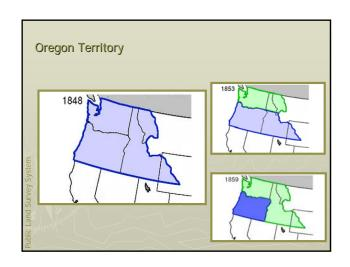
Subdivide townships into 36 Sections, each one mile square. on Township Line, 80 chains (1 mi.) west of Range Line; Neur Township Line, 80 chains (1 mi.) west of Range Line; Run True North (not parallel to east line as specified in 1973 Manual) 80 chains (1 mi.) to NW corner of section, setting quarter corner along line; Township Subdivision along line; Run random line east to intersect Range Line, setting temporary quarter corner along line. If closure is within tolerance, hold found corner to the line of the l . , From The NW corner of 5th tier north, continue to run north between sections in the 6th tier, to 80 chrs.). Hold found common corner of 5th tier, to 80 chrs.). Hold found common corner of 5th Township Line and run true line south, back to 5E corner of section, setting permanent quarter corner 40 chains north of SE corner (not midpoint). * 1855 Manual; East / West lines to be 80 chains +/- 100 links; North / South lines to be 100 links of equal length.

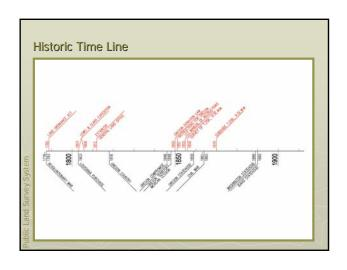


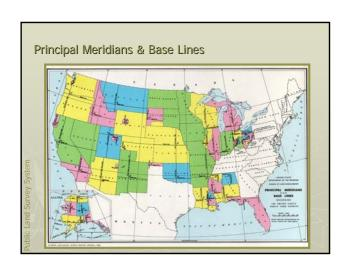
History of Public Domain 1. Colonization 2. Land Ordinance Act of 1785 A. Purpose: (facilitate the orderly settlement of the midwest ...) a) Survey before settlement b) Design to be mathematically consistent everywhere c) Create standard Land unit – Section i. Uniform shape ii. Area (640 acres) iiii. Marked on the ground 3. 1803 – Louisiana Purchase 4. 1818 – Oregon Country 5. 1846 – Oregon Compromise 6. 1848 – Oregon Territory 7. 1848 – Mexican Cession 8. 1850 – DLC Act 9. 1851 – Instructions for Public Lands in Oregon 10. 1855 – Manual of Instructions (1st Edition)








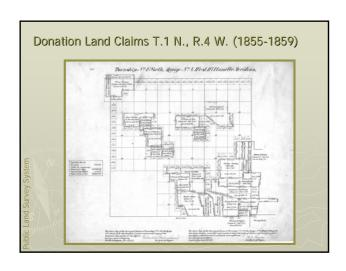





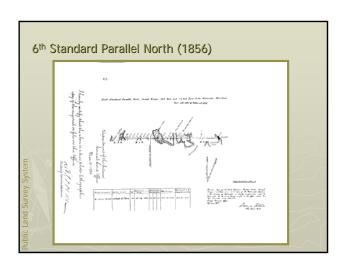
Local Original Surveys 1. 1851 Initial Point – John Preston w/James Freeman & William Ives 2. Willamette Meridian 3. 1855–1859 – D.L.C.'s in T.1 N. R.4 W. 4. 1855 / 1856 - 6th Standard Parallel 5. 1856 – T.25 N. R.5 E. 6. 1870 – Subdivide T25N, R5E




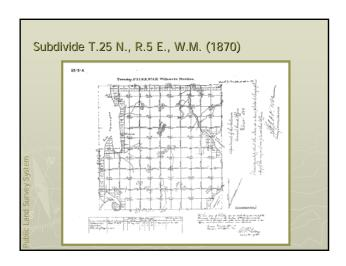















R	etracement Survey	
	Review Boundary Description Subdivide Section (Breakdown)	
	Dependent Resurvey	
system		
I Survey S		
blic Land		
Pu		